# Characterizing feeds and feed availability in Sud-Kivu province, DR Congo Samy B. Bacigale<sup>1</sup>, Birthe K. Paul<sup>2</sup>, Fabrice L. Muhimuzi<sup>1</sup>, Neville Mapenzi<sup>3</sup>, Michael Peters<sup>4</sup> and Brigitte L. Maass<sup>2</sup>





<sup>1</sup> Université Evangélique en Afrique (U.E.A.), Bukavu, DR Congo: <u>bcgs</u> amy@yahoo.fr;fabriceml@yahoo.fr International Center for Tropical Agriculture (CIAT), Nairobi, Kenya: <u>b.paul@cgiar.org</u>; <u>b.maass@cgiar.org</u> Centre de Recherche en Sciences Naturelles (CRSN), Station de Lwiro, Sud-Kivu, DRC: <u>newtilemapenzi30@yahoo.fr</u> International Center for Tropical Agriculture (CIAT), Cali, Colombia: <u>M.Peters-CIAT@cgiar.org</u>

### Introduction

- Animal husbandry in Sud-Kivu province of the Democratic Republic of the Congo (DRC) is gradually moving towards stall feeding, due to demographic pressure and scarcity of collectable forages.
- Feed is considered one of the main constraints faced by livestock production, especially in the dry season.
- The livestock feeding situation is exacerbated by unaffordable, fluctuating prices and inaccessibility of feed concentrates as well as lack of cultivated, improved forages adapted to marginal conditions that would not compete with food crops for land.
- This study aimed to assess specific constraints and opportunities in the current feeding systems, as well as feed availability in this area





PRA in Mohongoza - Kalehe territoire 02° 04'10.4" S, 28° 53'54.6"E, 1585 m asl

PRA in Cirunga - Kabare territoire 02° 29'46.4"S, 28° 47'26.0"E, 2001 m asl

Results

## Materials and Methods

The study was conducted in 4 sites representing the agro-ecological conditions of Sud-Kivu: Muhongoza (Kalehe territoire), Cirunga (Kabare territoire), Tubimbi and Kamanyola (both in Walungu territoire), and applying 2 approaches:

- 1. Feed Assessment Tool (FEAST) applied (by Duncan et al. 2012): Participatory Rural Appraisal (PRA) with 21 to 34 farmers per site,
  - including all wealth categories, age and gender of farmers Individual interviews to collect specific quantitative information
- from 9 households in each site. 2. Forage identification: 2 key informants per site to show the forage species usually fed to their animals. Morphological description were conducted on those plants and their biotope before the identification of herbarium specimens.



PRA in Tubimbi - Walungu territoire 02° 48'44.2"S, 28° 35'28.8"E, 1073 m asl.



PRA in Kamanyola - Walungu territoire 02° 44'13.7"S, 29° 00'04.2"E, 973 m asl.

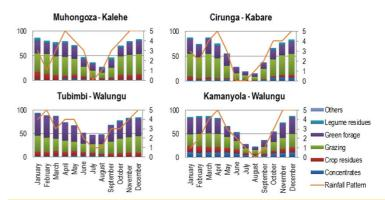


Fig. 1. Feed resource availability throughout the year as assessed by the FEAST method (Duncan et al., 2012) in four locations (Muhongoza, Cirunga, Tubimbi, Kamanyola) of three territoires (Kalehe, Kabare and Walungu)

### Opportunities to overcome issues

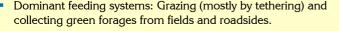
- Identify socio-ecological niches for cultivated, improved forages with high biomass yield and tolerance to drought stress
- Places to establish the improved forages once adopted:
  - Roadsides near homestead
  - Banana plantations because of microclimate
  - Edges of fields in contour bands for additional erosion control
  - Sloping and degraded lands without competition for crop cultivation

## Acknowledgement

Thanks to respondents to FGDs and interviews; this study received financial support by AusAID under the Africa Food Security Initiative and through the CSIRO-BecA/ILRI Hub partnership.

#### References


Neneral Content Neuronal Neuronal Stur W (2012) . ILRI, Addis Ababa, Ethiopia. Katunga DM, Ngabo T, Bacigale SB, Muhimuzi FL and Maass BL (2011) Tropentag Conference, Development on the margin, October 5-7, 2011, Bonn, Germany. Abstract Maass BL, Katunga-Musale D, Chiuri WL, Gassner A and Peters M (2012) Tropical Animal Health and Production 44, 1221-1232.



- Only 37% of farmers cultivate forages on small spaces, without further extension due to lack of seeds and vegetative propagating materials; cultivated forages contribute only 6% to the diet of animals.
- 93 different forage species identified belonging to 19 botanical families (Table 1); dominant families were Poaceae, Asteraceae and Fabaceae.
- High linkage of feed availability to rainfall pattern with a great shortage from May to September (Dry Season) observed (Fig. 1).

#### Table 1. Forage species collected by farmers in Sud-Kivu and botanical families

Botanical family	Representation of forage species			
	Kalehe (N)	Kabare (N)	Walungu (N)	General Mean (%)
Poaceae	15	19	27	41.8
Asteraceae	8	11	19	26.0
Fabaceae	3	1	6	6.6
Convolvulaceae	1	2	2	3.4
Cyperaceae	3	1	0	2.7
Amaranthaceae	0	1	3	2.7
Musaceae	1	1	2	2.7
Others	6	5	9	14.1
Total	37	41	68	100.0



Presented at the 22<sup>nd</sup> International Grassland Conference 'Revitalising grasslands to sustain our communities', 15-19 Sep. 2013 in Sydney, Australia